

CERTIFIED LAND CORNER RECORDATION --

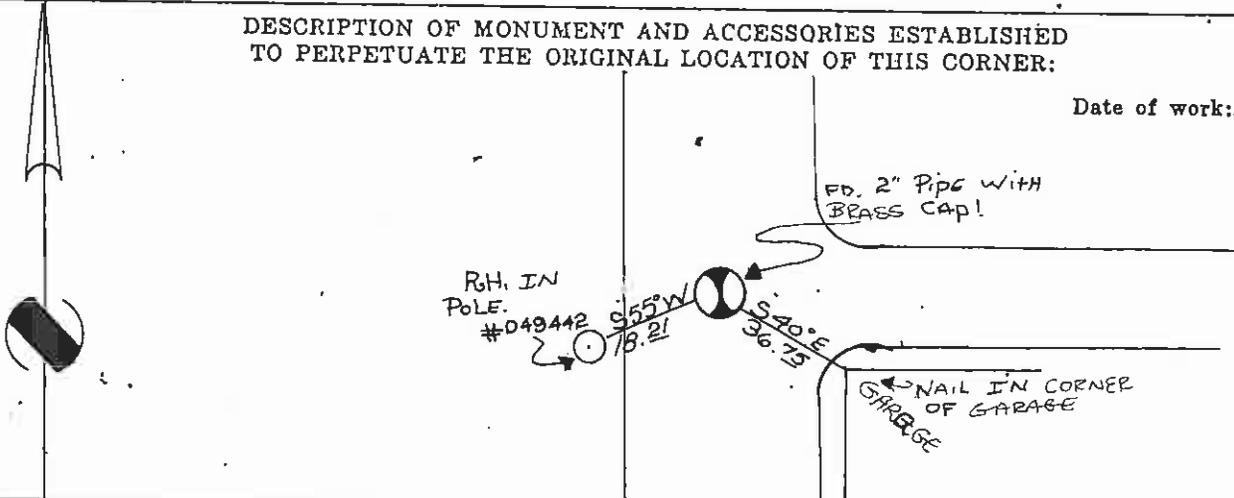
61-239502

DESCRIPTION OF CORNER EVIDENCE FOUND, AND ORIGINAL RECORD (IF KNOWN)

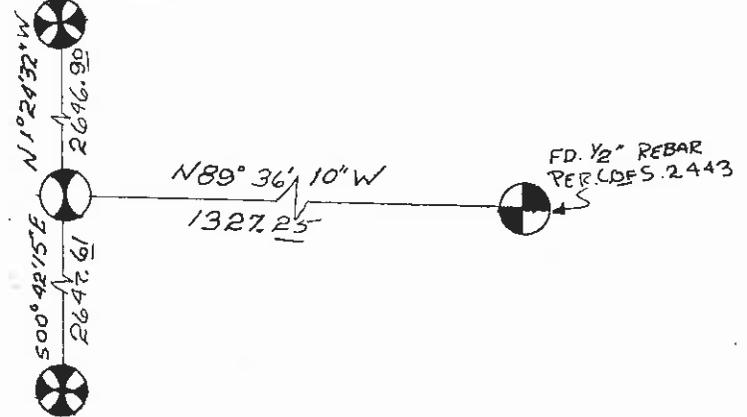
FOUND A 2" PIPE WITH BRASS CAP! NO ORIGINAL EVIDENCE FOUND!

DESCRIPTION OF MONUMENT AND ACCESSORIES ESTABLISHED TO PERPETUATE THE ORIGINAL LOCATION OF THIS CORNER:

Date of work:.....



SKETCH, WITH COURSE AND DISTANCE TO ADJACENT CORNERS IF DETERMINED IN THIS SURVEY. (MAY SKETCH OR PASTE REPRODUCTION ON REVERSE SIDE.)



Surveyor's Seal



I, certify that the information shown herein is true and correct.

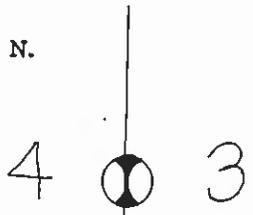
Signature of Ground Party Chief

C. W. Doyle

I, certify that I have carefully performed or reviewed the work done on the diagrammed corner as reported on this recordation form and approve the same.

Signature of Surveyor

DIAGRAM OF CORNER:



Corner recorded on the sheet W 1/4 OF SEC. 3 T26N R19W

2516-S Registration Number

of Clerk and Recorder, County of Lake, State of Montana

"corner record" was filed for record on the 15th day of FEBRUARY 1978 at 9:58 A. M. Ethel M. Harding, Lake County Clerk & Recorder By Gloria A. Wilson Deputy County Official

239502 C-796

Cross Index No. C-13 T. 26N R. 19W Mer.