## INSTRUCTIONS

- . Original and/or subsequent record used to evaluate the corner position.
- 2. Description of evidence found, note discrepancies in the record, state method of establishing lost or obliterated
- 3. Description of monument and accessories set to perpetuate the corner position.
- 4. Sketch of corner, show all pertinent data which can best be shown in a sketch example, corner marking, topography ties, position of accessories, etc.
- 5. Certification must be signed and sealed by Land Surveyor registered in the State of Montana.
- 6. Fill in Cross Index & Section Diagram at bottom of sheet.

## CERTIFIED CORNER RECORDATION

1/4 Corner <u>SECTION 26 & 27 T. 16N R. 13W</u> P.M.M. <u>Powell</u>

ORIGINAL RECORD:

(1898 G.L.O.) Set a sand stone, 18x14x5 ins., 12 ins. in the ground, for 1/4 sec. cor., marked 1/4 on W face, from

A Pine, 6 ins. diam., bears N32°E, 15 lks. dist., marked "1/4 S. B.T."

SUBSEQUENT RECORD: (2012 Kurt A. Luebke) Found stone, 8x5x7 ins., marked with "1/4" on the west side . In place of the stone, set a 2 1/2" diameter x 30" long aluminum pipe monument with 3 1/4" aluminum cap marked as shown below and bury the stone alongside, from which establish the following new accessories:

> A 9" lodge pole bears S2°E, a distance of 18.5 feet, scribed "1/4 S26 BT" A 10" lodge pole bears N54°W, a distance of 19.9 feet, scribed "1/4 S27 BT "

Set a Steel post with Forest Service Land Survey Monument and Property Boundary decals west of monument, 2 feet distant.

**EVIDENCE FOUND:** 

Found 3 1/4" aluminum cap marked as shown below, from which:

A 10" dead lodgepole pine bears S2°E, a distance of 18.5 feet, scribed "1/4 S26 BT" A 11" lodgepole pine bears N54°W, a distance of 19.9 feet, scribed "1/4 S27 BT"

PERPETUATION:

The monument was left as found, from which establish the following new accessories:

A 8" lodgepole pine bears S12°W, a distance of 23.9 feet, scribed "1/4 S27 BT"

All BT's have BT & LSM signs, snowblazes and red painted rings.

Corner lies on a 5% easterly facing slope, ±30 south of a road.

Date of Survey: September 2013

Compass declination 14°

NAD 83 coordinates for this corner:

Latitude =  $47^{\circ}06'50.121"N$  Longitude =  $113^{\circ}13'07.154"W$ NOTE: These coordinates are to be used as a search tool only.



FOUND 3-1/4 ALUMINUM CAP 10" DEAD LODGEPOLE 8" LODGE POLE <sup>LE</sup> (Not to Scale) SKETCH OF CORNER CERTIFICATION

tly represents work performed

Date: November 30 , 2013

Reg. No. 13237

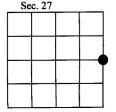
DJ&A P. C Employer:

170561 Fee: \$0.00 Bk Pg

POWELL COUNTY Filed 12/10/2013 was no Return To: FILING

book N

County Official



corner this sheet

orner

## INSTRUCTIONS

- Original and/or subsequent record used to evaluate the corner position.
   Description of evidence found, note discrepancies in the record, state method of establishing lost or obliterated
- ment and accessories set to perpetuate the corner position.
- 4. Sketch of corner, show all pertinent data which can best be shown in a sketch example, corner marking, topography ties, position of accessories, etc.
- Certification must be signed and sealed by Land Surveyor registered in the State of Montana.
   Fill in Cross Index & Section Diagram at bottom of sheet.

## CERTIFIED CORNER RECORDATION

1/4 Corner SECTION 26 & 27 T. 16N R. 13W P.M.M. Powell County

ORIGINAL RECORD:

(1898 G.L.O.) Set a sand stone, 18x14x5 ins., 12 ins. in the ground, for 1/4 sec. cor., marked 1/4 on W face, from

which:

A Pine, 6 ins. diam., bears N32°E, 15 lks. dist., marked "1/4 S. B.T."

SUBSEQUENT RECORD: None

EVIDENCE FOUND:

Found stone, 8x5x7 ins., marked with "1/4" on the west side.

PERPETUATION:

In place of the stone, set a 2 1/2" diameter x 30" long aluminum pipe monument with  $3\frac{1}{4}$ " aluminum cap marked as shown below and bury the stone alongside, from which establish the following new accessories:

A 9" Lodge Pole bears S2°E, a distance of 18.5 feet, scribed "1/4 S26 BT " A 10" Lodge Pole bears N54°W, a distance of 19.9 feet, scribed "1/4 S27 BT "

Set a Steel post with Forest Service Land Survey Monument and Property Boundary decals west of monument, 2 feet distant.

All BT's have BT & LSM signs, snowblazes and red painted rings.

Corner lies on a 5% easterly facing slope, ±30 south of a road.

Date of Survey: June 2011 Compass declination 14°

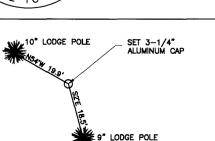
NAD 83 coordinates for this corner:

Latitude = 47°06'50.121"N Longitude = 113°13'07.154"W

NOTE: These coordinates are to be used as a search tool only.







(Not to Scale) SKETCH OF CORNER

N.T.S.

CERTIFICATION i, Henry Moua

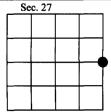
correctly represents work performed by me or under my direction in complian with the "Come

Reg. No. 13237 Date: January 22, 2013

DJ&A P. C. Employer: \_

169162 Fee: \$0.00 Bk Pg

POWELL COUNTY Filed 1/23/2013' At 9:55 AM
Diane S. Grey, Clk & Rodr By



corner this sheet